


Anderson-Cottonwood Irrigation District Operations Report August 8 –September 12

Remove Tree from Olney Creek














Clean bank in area



Missouri Tree
























Re-install fence



Livestock Damage Repair





Repair complete




Lateral 27 – Hopson Rd.






CCB – Hefflin Ditch 2000ft




























River Flows 8728 CFS

Canal Flows
235 CFS

Churn Creek
Bottom
55 CFS

The river is ramping down.

Season is coming to a close.

Looking forward to a productive off season

Thank you!!!